

November 13, 2019

- 8:30 A.M. Drainage
 VIEW REGULAR DRAINAGE MEETING AGENDA
 Courthouse Large Conference Room
- 10:00 A.M. Call To Order Courthouse Large Conference Room
- 3. Pledge Of Allegiance
- 4. Approval Of Agenda
- 5. Approval Of Minutes

Documents:

10-30-2019_MINUTES.PDF 10-31-2019_MINUTES.PDF 11-06-2019_MINUTES.PDF

6. Approval Of Claims For Payment

Documents:

VENDOR PUBLICATION REPORT 11-13-19.PDF

7. Utility Permits & Secondary Roads Department

Documents:

MIDLAND POWER UTILITY PERMIT APPLICATION.PDF WINDSTREAM UTILITY PERMIT APPLICATION.PDF

- 8. Application For Use Of Courthouse Grounds (Amended)
- 9. Sheriff's Monthly Report

Documents:

SHERIFF MONTHLY REPORT.PDF

10. Public Comments

Documents:

HARDIN COUNTY POLICY FOR PUBLIC COMMENT.PDF

11. Other Business

- 12. Adjournment/Recess
- 13. 1:30 P.M. Review Boards And Commissions Applications Courthouse Large Conference Room

HARDIN COUNTY BOARD OF SUPERVISORS MINUTES – OCTOBER 30, 2019 WEDNESDAY - 10:00 A.M. COURTHOUSE LARGE CONFERENCE ROOM

Chair Reneé McClellan called the meeting to order. Also present were Supervisors Lance Granzow and BJ Hoffman; and JD Holmes, Justin Ites, Megan Mollenbeck, Angela De La Riva, Dave Dunn, Micah Cutler, Pauline Lloyd, Donna Juber, Machel Eichmeier, Taylor Roll, Darrell Meyer, Jessica Sheridan, Curt Groen, Julie Duhn, Dave Mitchell, Mark Buschkamp, and Angela Silvey.

The Pledge of Allegiance was recited.

Granzow moved, Hoffman seconded to approve the agenda as posted. Motion carried.

Hoffman moved, Granzow seconded to approve the minutes of October 21, 2019 and October 23, 2019. Motion carried.

Granzow moved, Hoffman seconded to approve the October 30, 2019 claims for payment. Motion carried.

Utility Permits: None.

Secondary Roads Department:

County Engineer Taylor Roll advised his crew is continuing to patch concrete in various locations, and he received multiple complaints about the lowered speed limit on S75.

Hoffman moved, Granzow seconded to approve the final plans for Bridge 16095. Motion carried.

Hoffman moved, Granzow seconded that the following Resolution No. 2019-42, Tax Abatement, on Hardin County Parcel No. 871907432004, be adopted. Roll Call Vote: "Ayes" Hoffman, Granzow, and McClellan. "Nays" None. Resolution No. 2019-42 is hereby adopted as follows:

RESOLUTION 2019-42

TAX ABATEMENT

Whereas, Iowa Code Section 445.63 states that when taxes are owing against a parcel owned or claimed by the state or a political subdivision of this state and the taxes were owing before the parcel was acquired by the state or a political subdivision of this state, the county treasurer shall give notice to the appropriate governing body which shall pay the amount of the taxes due. If the governing body fails to immediately pay the taxes due, the board of supervisors shall abate all the taxes.

Whereas, the City of Eldora, was issued a certificate of change of title to the property formerly owned by Ronald and Karla Ferch on October 25, 2018 by Quit Claim Deed 2018 2868.

Whereas, the Hardin County Treasurer notified the City of Eldora of delinquent taxes owing by mailing official notice of delinquent taxes May 1, 2019, and

Now therefore, be it resolved that the Board of Supervisors shall instruct the Hardin County Treasurer to cancel the Hardin County tax sale 11269 and abate all the following listed net special assessments, net taxes, all interest, and costs on the following property:

The West Half (W1/2) of lot Six (6) and the East Half (E1/2) of Lot Seven (7), Sayers Sub-division of Out Lot Twelve (12), Eldora, Hardin County, Iowa, (Locally known as 1607 15th Ave, Eldora, Iowa)

County of Hardin, Parcel number 871907432004.

Net Special Assessment Year 2009	\$ 505.10
Net Special Assessment Year 2013	\$ 581.50
Net Special Assessment Year 2014	\$ 55.00
Net Special Assessment Year 2015	\$ 345.00
Net Special Assessment Year 2016	\$ 120.00
Net Special Assessment Year 2017	\$ 130.00
Net Special Assessment Year2017	\$ 105.00
Net Tax for Assessment Year 2010	\$ 270.00
Net Tax for Assessment Year 2011	\$ 250.00
Net Tax for Assessment Year 2012	\$ 216.00
Net Tax for Assessment Year 2013	\$ 230.00
Net Tax for Assessment Year 2014	\$ 236.00
Net Tax for Assessment Year 2015	\$ 240.00
Net Tax for Assessment Year 2016	\$ 238.00
Net Tax for Assessment Year 2017	\$ 260.00
Cost	\$ 56.00
Interest accrued	\$4,144.00
Total to be abated	\$7,981.60

Passed and approved this 30th day of October 2019.

/s/ Reneé McClellan Renee' McClellan, Chairman Hardin County Board of Supervisors

Attest:
/s/ Jessica Lara

Jessica Lara, Hardin County Auditor

Hoffman moved, Granzow seconded that the following Resolution No. 2019-43, Tax Abatement, on Hardin County Parcel No. 891902256014, be adopted. Roll Call Vote: "Ayes" Hoffman, Granzow, and McClellan. "Nays" None. Resolution No. 2019-43 is hereby adopted as follows:

RESOLUTION 2019-43

TAX ABATEMENT

Whereas, Iowa Code Section 445.63 states that when taxes are owing against a parcel owned or claimed by the state or a political subdivision of this state and the taxes were owing before the parcel was acquired by the state or a political subdivision of this state, the county treasurer shall give notice to the appropriate governing body which shall pay the amount of the taxes due. If the governing body fails to immediately pay the taxes due, the board of supervisors shall abate all of the taxes.

Whereas, the City of Ackley, was issued a certificate of change of title to the property formerly owned by Vern C Early on July 30, 2018 by court order EQCV10271.

Whereas, the Hardin County Treasurer notified the City of Ackley of the taxes due August 20, 2019 and no payment has been received.

Now therefore, be it resolved that the Board of Supervisors shall abate all of the following listed net taxes, and all interest, on the following property:

Lot 1-2, Block 27, Ackley original town, Ackley. County of Hardin, Parcel number 891902256014.

Net tax for payable year 2018/2019	\$ 442.00
Interest	\$ 3.00
Total to be abated	\$ 445.00

Passed and approved this 30th day of October 2019.

/s/ Reneé McClellan Renee' McClellan, Chairman Hardin County Board of Supervisors

Attest:
/s/ Jessica Lara
Jessica Lara

Hardin County Auditor

Hoffman moved, Granzow seconded that the following Resolution No. 2019-44, Resolution on Application for Suspension of Taxes, on Hardin County Parcel No. 871912400006, be adopted. Roll Call Vote: "Ayes" Hoffman, Granzow, and McClellan. "Nays" None. Resolution No. 2019-44 is hereby adopted as follows:

Board Resolution: 2019-44

Be It Resolved that the taxes of Cynthia Lee Hudson, f/k/a Cynthia Lee Miller, be suspended, under the provisions of Iowa Code 427.9.

Motion by: Hoffman

Seconded by: Granzow

Ayes: 3 Nays: 0

/s/ Reneé McClellan, Chairman, Board of Supervisors

Date: 10/30/2019

Granzow moved, Hoffman seconded to approve the discharge of Harli Schutt, part-time Correctional Officer, effective 10/22/2019. Motion carried.

Public Comments:

Megan Mollenbeck, Hansen Family Hospital, spoke about a partnership between the VA and Hansen Family Hospital that allows veterans to receive care locally upon prior approval.

Other Business: None.

Hoffman moved, Granzow seconded to adjourn. Motion carried.

At 2:00 p.m. Chair Reneé McClellan reconvened the meeting for a budget work session with the County Engineer. Also present were Supervisors Lance Granzow, and BJ Hoffman; and Taylor Roll, Luke Davison, Greg Ringena, Mark Oliver, and Angela Silvey.

Discussion was held on whether or not to keep the IRVM program under Secondary Roads, with all supervisors agreeing the current arrangement should be made permanent.

Also discussed were the following topics:

- 1. Contracting weed spraying
- 2. Retaining or selling IRVM capital equipment

- 3. Performing hydroseeding and brush and tree control in-house
- 4. Hiring a full-time floater/utility person
- 5. Expensing all mowing and brush cutting labor to IRVM
- 6. Weed Commissioner qualifications and potentially appointing Luke Davison, IRVM Roadside Vegetation Specialist, to that role
- 7. Rewriting the IRVM plan
- 8. Projected rock expenses for 2020

Roll was tasked with drawing up a Request for Proposals for weed spraying and sending it out for bid. Granzow noted the response would determine whether or not the County should hire a contractor, and whether or not the County should sell its spray equipment.

Re-addressing finding money for rock, Granzow suggested pulling an estimated \$300,000 from Capital Projects, or using \$0.5 million of the \$1 million originally budgeted for the HVAC loan.

The meeting adjourned at 3:37 p.m.	
Reneé McClellan, Chair	Jessica Lara
Board of Supervisors	Hardin County Auditor

HARDIN COUNTY BOARD OF SUPERVISORS MINUTES – OCTOBER 31, 2019 THURSDAY - 1:00 P.M. COUNTY ATTORNEY'S OFFICE CONFERENCE ROOM

Chair Reneé McClellan called the meeting to order. Also present were Supervisors Lance Granzow and BJ Hoffman; and Darrell Meyer and Angela Silvey.

Hoffman moved, Granzow seconded to go into closed session as allowed under Iowa Code Section 21.5(1)(a) to discuss matters of lease agreements. Roll Call Vote: "Ayes" Hoffman, Granzow, and McClellan. "Nays" None. Motion carried.

Following discussion, Hoffman moved, Granzow seconded to return to open session. Roll Call Vote: "Ayes" Hoffman, Granzow, and McClellan. "Nays" None. Motion carried.

Hoffman moved, Granzow seconded to adjourn. Motion carried.

	,
Reneé McClellan, Chair Board of Supervisors	Jessica Lara Hardin County Auditor

HARDIN COUNTY BOARD OF SUPERVISORS MINUTES – NOVEMBER 6, 2019 WEDNESDAY - 10:00 A.M. COURTHOUSE LARGE CONFERENCE ROOM

Chair Reneé McClellan called the meeting to order. Also present were Supervisors Lance Granzow and BJ Hoffman; and Matt Rezab, Dave Dunn, Pauline Lloyd, Curt Groen, Linn Adams, JD Holmes, Micah Cutler, Bob Jeske, Donna Juber, Taylor Roll, Machel Eichmeier, Julie Duhn, Lori Kadner, and Angela Silvey.

The Pledge of Allegiance was recited.

Hoffman moved, Granzow seconded to approve the agenda, with the following item removed: Recommendation to the DNR on Animal Feeding Operation Construction Permit for Corner Pork Site. Motion carried.

Granzow moved, Hoffman seconded to approve the November 6, 2019 claims for payment. Motion carried.

Utility Permits: None.

Secondary Roads Department:

County Engineer Taylor Roll advised State Highway 14 has reopened, and his crew would be removing the speed limit signs on S75. He also advised he and Bruce Dieken, Assistant to the County Engineer, inspected the ditches and culverts on S75, and a major overhaul is needed.

Hoffman moved, Granzow seconded to approve sending a letter to Director Joyce Flinn at Iowa Homeland Security and Emergency Management. The letter recapped a meeting held October 23, 2019 to review the County's hazard mitigation plan. Motion carried.

Granzow moved, Hoffman seconded to approve the completed FY 2019 Cost Allocation Plan. Motion carried.

Linn Adams, Community Services Director, spoke about a budgeting change for the Friendship Club which must take effect July 1, 2021, per the Iowa Department of Management. Adams laid out two options for maintaining continuity of services, creating a 501(c)(3) or aligning with another agency. The Supervisors agreed to explore the 501(c)(3) option. Adams, County Attorney Darrell Meyer, and Hoffman will meet and present their recommendations to the Board at a later date.

Hoffman moved, Granzow seconded to approve the WageWorks Flexible Benefits Agreement for 2020. Motion carried.

Granzow moved, Hoffman seconded to approve the Auditor's Monthly Report for October 2019. Motion carried.

Hoffman moved, Granzow seconded to approve the Recorder's Monthly Report for October 2019. Motion carried.

Hoffman moved, Granzow seconded to direct County Attorney Darrell Meyer to review for the purpose of making any recommended action or amending Ordinance No. 29, Article XXIII (Non-Commercial Wind Energy Conversion System Permitted Uses and Commercial Conditional Use Wind Energy Conversion System Standards). Motion carried.

Public Comments:

Bob Jeske asked the Board what it intended to accomplish with the above-mentioned wind energy review. Julie Duhn inquired into the contents of the current wind energy ordinance.

Other Business: None.

Reneé McClellan, Chair	Jessica Lara

Airman North Control	¢206 E2
Alliant Engrav	\$306.53
Alliant Energy	\$340.29
Angela J Silvey	\$27.56
BC Roofing Becca Junker	\$400.00 \$434.65
Beth Shanks	\$124.65 \$10.00
Bowman and Miller-P.C.	•
Brad Howland	\$7,900.00
Builders FirstSource	\$500.00 \$47.05
	\$17.95
Campbell Supply Co	\$407.44
Casey's General Store Center Associates	\$24.31
7.0000.0000	\$310.00
Central Iowa Distr Inc	\$469.50
Central Iowa Fabrication	\$5.71
CenturyLink	\$4.20
Chelsey Ites	\$410.90
City of Alden	\$29.34
City of Eldora	\$432.50
City of Iowa Falls	\$90.08
City of Radcliffe	\$68.86
Concrete Inc	\$9,570.37
Connie J Mesch	\$50.00
Corporate Translation Services Inc dba Language Link	\$2.54
Culligan	\$315.35
Culligan Water	\$59.10
Dale Howard	\$412.10
Denise Smith	\$12.60
Eldora City Ambulance	\$1,460.00
Eldora Hardware	\$24.57
Electronic Engineering Co	\$1,856.42
Fastenal	\$38.73
Franklin County Sheriff	\$49.50
Galls Incorporated	\$646.93
Gary Chaplin Trucking	\$169.91
GATR of Des Moines, Inc	\$117.44
Gehrke Quarries, Inc.	\$925.84
Greenbelt Home Care	\$2,697.56
Hardin Co Solid Waste & Recycl	\$15.00
Hardin Co Tire & Service Inc	\$1,818.33
Hardin County Sheriff	\$49.00
Hawkeye West Pest Control	\$59.00
Heart of Iowa	\$3,267.37
Innovative Ag Services	\$1,677.77
Iowa Regional Utilities Assoc.	\$45.97
Kirk Ridout	\$625.00
Lawson Products Inc	\$1,282.54
Marla Kay Williams	\$212.20
Mid American Energy	\$16.70
Mid-America Publishing Corp	\$1,810.29
Mid-lowa Community Action Inc.	\$187.50
Mindy R McLeland	\$19.80
Murphy Tractor & Equipment	\$916.28
NAPA Auto Parts	\$65.47
Peggy Liekweg	\$100.00
Pomp's Tire Service	\$3,316.00
Priority Dispatch	\$98.00
Quality Automotive Inc	\$36.50
R Comm Wireless	\$3,000.00
Radcliffe Telephone Co	\$313.57
Reliable1	\$62,195.95
Shield Pest Control	\$60.00
Sonus Language Services LLC	\$500.50
Star Equipment	\$405.00
Storey Kenworthy	\$129.95
Story County Sheriff	\$146.00
Summit Food Service LLC	\$4,016.47
Terry's Truck & Trailer, LLC	\$7,607.46
US Bank Equipment Finance	\$1,660.19
Veridian Credit Union	\$2,156.57
William J Hoffman	\$207.00
Windstream	\$327.50

Youth Shelter Care of North	\$2,285.85
Grand Total	\$130,919.51
Renee McClellan, Chair	Jessica Lara
Board of Supervisors	Hardin County Auditor



Permit No:				
☐ Underground ☐ Aerial		☐ Permanent Insta ☐ Temporary Insta		
agrees to comply with the fo	llowing permit require med necessary to pr	ements. Compliance shall to omote public health, safety	er and sewer utilities. The apple determined by the sole disc and general welfare. These ior to installation.	
APPLICANT NAME:				
STREET ADDRESS:				
CITY:		STATE:	ZIP:	
PHONE:	FAX:	CONTACT PER	RSON:	
TYPE OF WORK:				

1 LOCATION PLAN

An applicant shall file a completed location plan as an attachment to this Utility Permit Application. The location plan shall set forth the location of the proposed line on the secondary road system and include a description of the proposed installation.

2. WRITTEN NOTICE

At least five (5) working days prior to the proposed installation, an applicant shall file with the County Engineer a written notice stating the time, date, location, and nature of the proposed installation.

3 INSPECTION

The County Engineer may provide a full-time inspector during the installation of all lines to ensure compliance with this Utility Permit. The inspector shall have the right, during reasonable hours and after showing proper identification, to enter any installation site in the discharge of the inspector's official duties, and to make any inspection or test that is reasonably necessary to protect the public health, safety, and welfare.

4. INSPECTION FEES

The applicant shall pay actual costs directly attributable to the installation inspection conducted by the County Engineer. Within thirty (30) days after completion of the installation, the County Engineer shall submit a statement for inspection services rendered. The applicant agrees to reimburse the county within thirty (30) days of billing.

5. REQUIREMENTS

The installation inspector shall assure that the following requirements have been met:

- A. Construction signing shall comply with the Manual on Uniform Traffic Control Devices
- B. Depth (Add additional depth if ditch has silted to the thickness of the deposited silt.) The minimum depth of cover shall be as follows:

 Telecommunications......36"
 Electric.......48"

 Gas.........48"
 Water......60"

 Sewer.........60"

- C. Minimum roadway overhead clearance for utility lines shall be 20 feet.
- D. The applicant shall use reference markers in the right-of-way (ROW) boundary to locate line and changes in alignment as required by the County Engineer. A permanent warning tape shall be placed one (1) foot above all underground utility lines.
- E. All tile line locations shall be marked with references located in the ROW line.
- F. No underground utility lines shall cross over a crossroad drainage structure without approval from the County Engineer.
- G. Residents along the utility route shall have uninterrupted access to the public roads. An all weather access shall be maintained for residents adjacent to the project.
- H. After construction, granular surfacing shall be added to the road by the applicant to restore the road to its original condition. After surfacing has been applied, the road surface shall be reviewed by the County Engineer once the road has been saturated, to determine if additional surfacing on the roadway by the applicant is necessary.
- All damaged areas within the ROW shall be repaired and restored to at least their former condition by the
 applicant or the cost of any repair work caused to be performed by the county will be assessed against
 the applicant.
- J. Areas disturbed during construction which present an erosion problem shall be solved by the applicant in a manner approved by the County Engineer.
- K. All trenches, excavations, and utilities that are knifed shall be properly tamped.
- L. All utilities shall be located between the bottom of the backslope and the bottom of the foreslope, unless otherwise approved in writing by the County Engineer prior to installation.
- M. Road crossing shall be bored. The depth below the road surface shall match the minimum depth of cover for the respective utility.

6. NON-CONFORMING WORK

The County Engineer may halt the installation at any time if the applicant's work does not meet the requirements set forth in this Utility Permit Application.

7. COUNTY INFRACTION

Violation of this permit is a county infraction under Iowa Code Section 331.307, punishable by a civil penalty of \$100 for each violation. Each day that a violation occurs or is permitted to exist by the applicant constitutes a separate offense.

8. HOLD HARMLESS

The utility company shall save this county harmless of any damages resulting from the applicant's operations. A copy of a certificate of insurance naming this county as an additional insured for the permit work shall be filed in the County Engineer's Office prior to installation. The minimum limits of liability under the insurance policy shall be \$1,000,000.

9. PERMIT REQUIRED

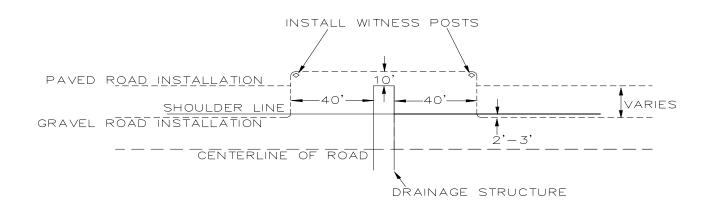
No applicant shall install any lines unless such applicant has obtained a Utility Permit from the County Engineer and has agreed in writing that said installation will comply with all ordinances and requirements of the county for such work. Applicants agree to hold the county free from liability for all damage to applicant's property which occurs proximately as a result of the applicant's failure to comply with said ordinances or requirements.

10. RELOCATION

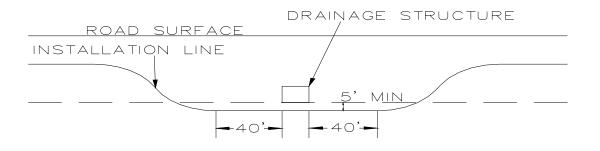
The applicant shall, at any time subsequent to installation of utility lines, at the applicant's own expense, relocate or remove such lines as may become necessary to conform to new grades, alignment or widening of ROW resulting from maintenance or construction operations for highway improvements.

DATE:	COMPANY:
SIGNATURE: Filled out online	
RECOMMENDED FOR APPROVAL	
DATE:	
	COUNTY ENGINEER
APPROVAL:	
DATE:	CHAIRMAN BOARD OF SUPERVISORS

NON-BORED INSTALLATION DETAIL



BORED INSTALLATION DETAIL



January 2012

500 BH 9-00 Material Ticket Complt Retmt. Complt Const. Complt Name 4 mile line Location #: Address: SKETCH OF WORK 1530 -- 7432 0-41 rebuild PA I-AVE 30 Crew Initials JOB BRIEFING Map Reference Pole No. Fault Current Available Hazardous Induced Voltg Presence Prtctive Grds **Environmental Condition** Equipment Grounds Pole Condition Nominal Voltage U 0 1 3 U 8 202 Pri. (Back) Span. 200 200 Phase Sub Line Sec. Feeder Poles H & C Pri. Unit 353 40-3 40-3 35-3 40-3 403 35-5 2 40-3 35 Misc. 7 IOWA 93 MIDLAND POWER COOPERATIVE Misc. Angle 0: CLIIP [.] OIIIO OIIIO Traffic Control Job Procedure Individual Job Duties Other Hazards Loc of Line Prtctve Dvc Other Utilities in Area Personal Prtctve Equip School Dist.: Township: ucl Twp. IJ Trans "G" 7 STAKING SHEET 5 步 "M2" Ohm 등 5 드 あ 88Z 15 Ground 50 50 3 Conductor Pri. Sec. O.H. CONSTRUCTION ACSR. ACS R No. TOTALS D #E[#]Unit X AND 310 5 W 25 Lead X System Improvement Retire No. Replace Replacement New Construction 3 URD Sec. Anchor "F" Pole Line Ft. - 12 1568 1568 Unit (Back) No. J or K Span N CU WORK ORDER CODE No. of Wires SECONDARY **5**184 Total Feet 1615 Wire Size Meter Conductor Pri. Sec. O.H. URD Pole Line Ft. RETIREMENT W TOTALS 00 Misc. & Remarks Desp Size Staked By WORK ORDER NO. Compltd By Sheet No. 0/h 60 A 14949 CH CILIP 40-3 T AM6-27 フレ 35-3 0 ま として Unit Kind 13276 740c# 330-1 N No. of Wires Date Date of CONST. T 9 ACSR 11/12/19 Total Feet No. 0 RET.

- P 500 BH 9-00 Const. Complt Retmt. Complt Material Ticket Complt SKETCH OF WORK Address: 141 20 Crew Initials JOB BRIEFING Map Reference Pole No. Equipment Grounds Pole Condition Environmental Condition Presence Prtctive Grds I 00 Hazardous Induced Voltg Nominal Voltage Fault Current Available 6 1 0 U ABC 376 SHC SHC 975G Pri. (Back) Span. Phase 9 Line Sec Poles H & C Pri. Unit 40-3 上のよ 383 35-3 35-3 503 35-3 35-3 35-3 Misc. 74 CLIP CLIP CLIP CIIIP Misc. 0 CIIIP Loc of Line Prtctve Dvc Other Utilities in Area Personal Prtctve Equip Individual Job Duties Other Hazards Traffic Control Job Procedure Township: School Dist.: Line Angle MAI Twp. ຜ Trans "G" 0 5 "M2" Ohm 元 5 15 HS. 5 S 115 Ground 88N 10) Conductor Pri. Sec. CONSTRUCTION ACS R ACS P No. TOTALS IJ Unit "E" 2 2 X 310 AND O.H. URD Lead X System Improvement Retire No. Replace Replacement Sec. Ancho "F" Pole Line Ft. 232 486 No. J or K Span N 32 No. of Wires SECONDARY 2390 Total Feet Wire Size Meter 1530-00 W Conductor Pri. Sec. RETIREMENT TOTALS Misc. & Remarks Size 4/6 Compltd By Sheet No. O.H. URD Pole Line Ft. MA 40-3 35-3 工5. CIIIP 0 Unit Kind ACSIR Date No. of Wires of CONST. UI 0 00 1 Total Feet No. RET

Name 4 mile

line rebuild 30

Location #:

1530 -- 7432

3 5

Feeder

Sub

IOWA 93 MIDLAND POWER COOPERATIVE

STAKING SHEET

Hardin

New Construction

Staked By

Date

11/12/19

WORK ORDER NO.

13276

740c# 330-1

WORK ORDER CODE

M> Material Ticket Complt Const. Complt Retmt. Complt 4 Name 4 mile line Rebuild 36 SKETCH OF WORK Address: Location #: Ave 1530 -- 7432 041 0 7 JOB BRIEFING Crew Initials Map Reference Pole No. 2 L S 5 22 2 90 0 **Environmental Condition** Equipment Grounds Pole Condition Fault Current Available Hazardous Induced Voltg Presence Prtctive Grds Nominal Voltage ABC 5 25 100 25 Pri. (Back) Span. 215 Phase 156 Line Sec. Sub Feeder Poles H & C Pri. Unit 40-3 35-3 353 35-3 353 35 403 40-3 35-300 Misc. 74 IOWA 93 MIDLAND POWER COOPERATIVE CLIP 2 10 Misc. Angle Loc of Line Prtctve Dvc Other Utilities in Area Personal Prtctve Equip Traffic Control Job Procedure Individual Job Duties Other Hazards (2, 24P School Dist.: Township: (Z)A5. Twp. ഗ Trans "G" 61 STAKING SHEET 0 式 I "M2" Ohm 云 INS. 15 5 HS. Ellis 88 N Ground 2 200 No. Conductor Pri. Sec. O.H. ALSR CONSTRUCTION TOTALS D Unit "E" (1) AND × 310 6 Lead System Improvement Retire No. Replace Replacement New Construction . URD ū Sec. J Anchor "F" Pole Line Ft. J. WORK ORDER CODE No. J or K 3 Unit No. of Wires SECONDARY (Back) Span 5217 2238 Total Feet Wire 1 Size Meter 1530-016 N Conductor Pri. Sec. O.H. URD Pole Line RETIREMENT TOTALS Misc. & Remarks Compltd By Sheet No. Staked By WORK ORDER NO. 2 A5.1 403 6-3 アニン H5. Carayp CITP 355 4 0 Unit Kind 740c#___ 13276 No. of Wires Date Date 11/12 CONST. ACSA J 6 330-1 Total Feet No. RET.

IOWA 93 MIDLAND POWER COOPERATIVE

	L
	١
	Ŀ
	ŀ
S	Ľ
-	!
—	ŀ
	1
	1
=	Г
	١.
STAKING	l
2	ŀ
SHEET	h
\Box	1
П	
-	1
	1
	1

WORK ORDER NO._

Name Line Robuild 4 miles 30

X	TOTALS	TOTALS XXXXX		500 BH 9-00
			Crew Initials 1 2 3 4 5 6	Material Ticket Complt
			Other Hazards	Compre
		ACSR X X 2304 / 2373		Retmt Complt
		x x 2304 3	tg	Const. Complt
Line No. of Total Feet Wires	Conductor Pri. Sec. O.H. URD Pole Line Ft.	Conductor Pri. Sec. O.H. URD Pole Line No. of Total Feet Ft. Wires	JOB BRIEFING Nominal Voltage Loc of Line Prictive Dvc Fault Current Available Other Hillities in Area	Section of the sectio
	RETIREMENT	ON		
			31 237 135-3 1/C1,111P H5.1	0
			32 237 135-3 1 CLIIP H5.1	0
		(3)	33 237 1 35-3 1 CLIP HI.I	541
	26+ 8, Dee 0		34 23 1 40 3 1 Cilif	C
12.17)
FI.12 3	77		35 243 1 40-3 1 CLIP H5.1	-0
E1.1 3				
P1.1 6	P		36 243 35.3 C2.210 H5.1	0
H5.) 7				
HI.I 3	H	8) 1 61.1 'N F1.12	37 243 1 40-3 1 C2.21P A5.1 HI.1"	
G1.3 1	G			Jo Ave
A5,1	A		38 209 1 35-3 1 c221P H5.1	0
0	C2			
	CI		39 209 1 35-3 CLIIP H5:1	Q
40-3 3	4			
35-3 7	1530-015	2 61.1 415 415 F1, 12 1 32.1T	40 209 11 35-3 11 CZ211 G1.3 HI.I	R
CONST. RET.		Ohm No. Unit 310 Lead "F" Unit (Back) Size No. J or K Span Meter	Span. Misc. Misc. Angle "G" "M2"	
No.	Misc & Remarks	GUY	Poles H & C Pri. Unit	⇒
Kind ACSR	3 Size 4/0	8N R 21W Sec. 33 Wire	Map Reference 74 Twp. 88	SKETCH OF WORK
Date	Compltd By	Retire No. Replace	Line Sec. School Dist.:	Phone#:
of	Sheet No.			
Date		System Improvement	Feeder Township:	Address: Co Have D41
)	Otto Da Bo	New Construction	County: H	Location #: 1530 7433
740c# 330-1		WORK ORDER CODE	15 Sub	The same

IOWA 93 MIDLAND POWER COOPERATIVE

S
-
D
_
2
9
S
I
П
Ш

Location #: \| \[\sqrt{530--7433} \]

ū

3 Feeder Sub

County:

New Construction

Staked By CH Date 11/12/19

740c# 330~1

WORK ORDER NO. 13276

WORK ORDER CODE

Name 4 mile line Rebuild 30

500 BH 9-00	Material	Retmt. C	Const. Compit											,	7	1					[A]	≽	SKE		Phone#:
)	Material Ticket Complt	Complt	ompit	=	Section of	n mung gaaanti 27 ti P			D41					AF SJULIUS AF NA ARON						ð			SKETCH OF WORK		s#·
_						•		0	O						X	₹	X Ax			Ø					(
	Crew Initials	Pole Cond Environm	Presence	Hazardou	JOB BRIEFING Nominal		4	エタン	43	44	5		46		Ch	200		10		50	45	DOID NO	Map Refe		ABC
	12	Pole Condition Environmental Condition	Presence Prtctive Grds	Fault Current Available Hazardous Induced Voltg	Voltage		228 3	728 13	228 3	228 1 3	328	-	257 1 3		257 3	356 1 35		18114		105 114	Span.	Pri. Poles H & C	Reference	Line Sec.	_ Fnase
	3						35-3 CI-IP	35-3 1 CLIP	35-3 1 CI.IIP	35-3 1 CLIP	35-3 1 CIAP	\parallel	35-3 1 CLIP		5.3 1 CILIP	5-3 C2.21		40-3 1 C2.21P		410-3 1 CILIP	Misc. Misc.	H&C Pri. Unit	74	*	
	4 5	Individual Job Duties Other Hazards	Traffic Control	Other Utilities in Area Personal Prtctve Equip	oc of Line Prto		P	70	P	P	PUAI		75		IP AS.I	A5.1		LIP		IP G1.3		- ine	Twp.	action pist.:	0 0 0 0 0 0 0 0 0 0 0 0 0 0 0 0 0 0 0 0
	6	Duties		n Area e Equip	ctve Dvc		15.1	H5.1	5.	11.5H	1		145.1		HI.I	=		HII PIII		3 HI.I	"M2" Ohm	Ground	888		***
TOTALS		AGR	_	4/0	Conductor Pri. Sec.	CONSTRUCTION			+		Mayor Statement Officers	CONTRACTOR DESCRIPTION		1	2 61.1	2 61.1		_		11 61.1	No. Unit		 R 		
X X X		>	< <	×	0.н	CTION			+		A Charles and the Charles of the Cha				515515	200				7.	310 Lead	YUĐ	2112	Re	Re
X		2	2	2176	URD Pole Line Ft.									The state of the s	'S P.12	5 71.12				F1.12	Т, ,	Anchor	Sec. 3	Retire No. Replace	Replacement
X		6	_	3	No. of Wires															1 32.17	Unit (Ba	SECONDARY	33	ace	
		2	170	6723	Total Feet																(Back) Size Span Meter	ARY	Wire		
TOTALS					Conductor Pri.	RETIREMENT					1530-				1530-026	1530 - 0:				1530-6		Misc	W		
XXX					Pri. Sec. O.H. URD	ENT					Oller				16/027	028				031/032		Misc. & Bemarks	Size 4/o	Compltd By	Ollegt NO.
_					Pole Line Ft.						J2.17	-	PI	H5.1	HI	A5.1 G1.3	CZZIP	CI.IIP	40-3	35-3	,	Unit	Kind		
X					No. of Total Feet Wires						_ 2	+	CJ	5	1	— x		7	မှာ	7	CONST. RET.	No.	d ACSP	Date	

500 BH 9-00 Retmt. Complt Const. Complt Material Ticket Complt SKETCH OF WORK 14 0 Crew Initials JOB BRIEFING Map Reference Pole No. CT 5 SI S 5 71 CT OS **Environmental Condition** Equipment Grounds Pole Condition Presence Prtctive Grds Fault Current Available Nominal Voltage ABC Pri. (Back) Span. 208 デー Phase 70 Line Sec Poles H & C Pri. Unit 35-3 35-3 40-3 153 15-103 103 45-3 4 40-3 Misc. 74 CLIP C1.10 CIIP CILIP Misc. 2.5 2::-6 Loc of Line Prtctve Dvc Other Utilities in Area Personal Prtctve Equip Other Hazards Traffic Control Job Procedure Individual Job Duties School Dist.: Line Angle As. Twp. S Trans "G" 6 15 "M2" 2 云 立 TS. 등 00 5 Ground 82 Ohm 2 Conductor Pri. Sec. CONSTRUCTION No. TOTALS N Unit "E" Ū 0 AND 310 O.H. URD Lead X Retire No. Replace Replacement Z Sec. F1.12 Anchor "F" Pole Line Ft. 2083 2005 34 No. J or K Unit No. of Wires S SECONDARY (Back) Span 2145 Total Feet 643 Wire Size Meter 1530-034 530-033 W TOTALS Conductor Pri. Sec. RETIREMENT Misc. & Remarks Size Compltd By Sheet No. O.H. URD 4/0 Pole Line Ft. CILIP 40-3 45-3 A5 35-3 T 50 0 エ Unit Kind No. of Wires Date of CONST. 1 ACSR 1 ō Total Feet No. RET

Location #: <u>1530 ~ - 7434</u>

Address:

DI-

w U

Feeder

Township:

System Improvement

New Construction

Staked By

S

Date

11/12/19

740c# 330-1

WORK ORDER NO._

WORK ORDER CODE

Sub

IOWA 93 MIDLAND POWER COOPERATIVE

STAKING SHEET

Name 4 mile

3

nebuild 30

TA) 500 BH 9-00 Retmt. Complt Const. Complt Material Ticket Complt Phone#: Address: SKETCH OF WORK Location #:)530 -- 7434 Name Unite line rebuild 30 KK Ave D41 R 0 7 JOB BRIEFING Crew Initials Map Reference Pole No. 70 Equipment Grounds Pole Condition Environmental Condition Presence Prictive Grds Nominal Voltage Fault Current Available 0 6 6 5 ABC. 5 S 00 215 I S HH Pri. (Back) Span. 日8 Phase Sub Feeder Line Sec. Poles H & C Pri. Unit 50-3 40-3 40-3 403 40-3 403 40-3 50-3 503 40-3 Misc. J CIIIP CLIP CLIP Misc. CILIP Loc of Line Prtctve Dvc Other Utilities in Area Personal Prtctve Equip Individual Job Duties Other Hazards Job Procedure Traffic Control 5 School Dist.: Township: County: Line Angle (DA5. Twp. ഗ Trans "G" STAKING SHEET 6 "M2" 3 र्क F5 古 200 Ground (36) Ohm 200 Conductor Pri. Sec. CONSTRUCTION No. TOTALS N 0 Unit "E" EI. × AND 310 O.H. URD Pole Line Ft. S Lead System Improvement Retire No. Replace New Construction S Replacement Sec. Anchor "F" D T C 100 78 7 34 WORK ORDER CODE Unit (Back) Size No. of Wires コシリ 72 SECONDARY Total Feet 1868 Wire 530-046 Conductor Pri. Sec. RETIREMENT TOTALS Misc. & Remarks 04 Size Compltd By Staked By WORK ORDER NO. Sheet No O.H. URD 4/0 Pole Line Ft. C: : P C2.2 上5 07 61.3 A5.1 50-3 下こ Unit Kind 740c# 330 -/ No. of Wires Date Date of CONST. دو J U 0 ACSA 11/12/19 No. Total Feet RET.

IOWA 93 MIDLAND POWER COOPERATIVE

-M-> 500 BH 9-00 Const. Complt Material Ticket Complt Retmt. Complt Name 4 mile line Rebuild 3\$ SKETCH OF WORK Address: Location #: 1530 --041 7435 Crew Initials JOB BRIEFING Map Reference Pole No. 7 73 7 75 78 76 70 77 Equipment Grounds Pole Condition Environmental Condition Presence Prtctive Grds ABC Hazardous Induced Voltg Nominal Voltage Fault Current Available S 5 00 SHO Pri. (Back) Span. Phase Feeder Sub Line Sec. Poles H & C Pri. Unit 45-3 45-3 80% 50-3 45-3 45-3 45-3 35-3 10-7 40-3 Misc. 77 M33 C2,218 333 Misc. Loc of Line Prtotve Dvc Other Utilities in Area Personal Prtotve Equip Traffic Control Job Procedure Individual Job Duties Other Hazards CLIP C Line Angle School Dist.: Township: Twp. បា "G" 6 F "M2" Ohm 云 115 Ż 15 5 3 Ż Ground 88 20 20 - GG TO ACSR Conductor Pri. Sec. O.H. URD CONSTRUCTION No. TOTALS R _Enit N N X AND 310 Lead × System Improvement Retire No. Replace Replacement New Construction Sec. F 12 Anchor "F" Pole Line Ft. 164 169 S WORK ORDER CODE No. Unit J or K No. of Wires W SECONDARY (Back) Span 2228 9899 Total Feet Wire Size Meter 1530-049 Conductor Pri. Sec. TOTALS RETIREMENT 00 Misc. & Remarks Veco Size Compltd By Sheet No. Staked By 4/10 O.H. URD Pole Line 50-3 453 40-3 35-3 00 M33 I 云 Unit Kind 740c# 330-1 _Date_ Date No. of Wires of CONST. r ACSR 11/12/19 Total Feet No. RET.

IOWA 93 MIDLAND POWER COOPERATIVE

STAKING SHEET

WORK ORDER NO._

M> 500 BH 9-00 Const. Complt Material Ticket Complt Retmt. Complt Name 4 mile Line SKETCH OF WORK Address: Location #: 1530 -- 7435 No of 8 141 Rebuild 30 8 JOB BRIEFING Crew Initials Map Reference Nominal Voltage Fault Current Available Hazardous Induced Voltg Presence Prtctive Grds Pole No. 86 00 Equipment Grounds Pole Condition Environmental Condition 200 2º 88 00 ABC S Pri. (Back) Span. 725 Phase Feeder 8 100 Sub 62 00 Line Sec. (J Poles H & C Pri. Unit 上5-3 40-3 40-3 45.3 45-3 40-3 45-3 Misc. 74 IOWA 93 MIDLAND POWER COOPERATIVE C2,21P C2.218 Misc. Angle 71.12 16.2 Traffic Control Job Procedure Individual Job Duties Other Hazards Loc of Line Prtctve Dvc Other Utilities in Area Personal Prtctve Equip School Dist.: Township: AS.21 Twp. 5 9.3 Trans "G" STAKING SHEET 6 王 "M2" Ohm 舌 5 288 5 F T Ground (3)p Awdin Conductor Pri. Sec. CONSTRUCTION ACSR No. TOTALS R Unit "E" 0 10 X GUY 2 2 310 35, O.H. URD System Improvement Retire No. Replace Replacement New Construction Sec. F1.12 FIIZ Anchor "F" Pole Line Ft. 6 WORK ORDER CODE 35 No. J or K Unit No. of Wires 32 IT SECONDARY (Back) Size Span Meter U 1723 Total Feet Wire 169 1530-052 6 Conductor Pri. Sec. O.H. URD Pole Line RETIREMENT TOTALS Misc. & Remarks Size Compltd By Sheet No. Staked By WORK ORDER NO. 13+36 213+36 () () () 0/14 0 CILIP 45-3 40-3 C6.21 0 CZZIP S F5 GIV Unit Kind 740c# 330-1 No. of Wires Date Date of CONST. 6 ACSR 11/12/19 Total Feet No. RET



Permit No:		_	
☐ Underground ☐ Aerial		☐ Permanent Installation☐ Temporary Installation	
agrees to comply with the follo the County Engineer as deem	owing permit require ed necessary to pro	nications, electric, gas, water and ements. Compliance shall be de omote public health, safety, and by the County Engineer prior to	termined by the sole discretion o general welfare. These
APPLICANT NAME:			
STREET ADDRESS:			
CITY:		STATE:	ZIP:
PHONE:	FAX:	CONTACT PERSON	N:
TYPE OF WORK:			

1 LOCATION PLAN

An applicant shall file a completed location plan as an attachment to this Utility Permit Application. The location plan shall set forth the location of the proposed line on the secondary road system and include a description of the proposed installation.

2. WRITTEN NOTICE

At lease five (5) working days prior to the proposed installation, an applicant shall file with the County Engineer a written notice stating the time, date, location, and nature of the proposed installation.

3 INSPECTION

The County Engineer may provide a full-time inspector during the installation of all lines to ensure compliance with this Utility Permit. The inspector shall have the right, during reasonable hours and after showing proper identification, to enter any installation site in the discharge of the inspector's official duties, and to make any inspection or test that his reasonably necessary to protect the public health, safety, and welfare.

4. INSPECTION FEES

The applicant shall pay actual costs directly attributable to the installation inspection conducted by the County Engineer. Within thirty (30) days after completion of the installation, the County Engineer shall submit a statement for inspection services rendered. The applicant agrees to reimburse the county within thirty (30) days of billing.

5. REQUIREMENTS

The installation inspector shall assure that the following requirements have been met:

- A. Construction signing shall comply with the Manual on Uniform Traffic Control Devices
- B. Depth (Add additional depth if ditch has silted to the thickness of the deposited silt.) The minimum depth of cover shall be as follows:

- D. The applicant shall use reference markers in the right-of-way (ROW) boundary to locate line and changes in alignment as required by the County Engineer. A permanent warning tape shall be placed one (1) foot above all underground utility lines.
- E. All tile line locations shall be marked with references located in the ROW line.
- F. No underground utility lines shall cross over a crossroad drainage structure without approval from the County Engineer.
- G. Residents along the utility route shall have uninterrupted access to the public roads. An all weather access shall be maintained for residents adjacent to the project.
- H. After construction, granular surfacing shall be added to the road by the applicant to restore the road to its original condition. After surfacing has been applied, the road surface shall be reviewed by the County Engineer once the road has been saturated, to determine if additional surfacing on the roadway by the applicant is necessary.
- I. All damaged areas within the ROW shall be repaired and restored to at least its former condition by the applicant or the cost of any repair work caused to be performed by the county will be assessed against the applicant.
- J. Areas disturbed during construction which present an erosion problem shall be solved by the applicant in a manner approved by the County Engineer.
- K. All trenches, excavations, and utilities that are knifed shall be properly tamped.
- L. All utilities shall be located between the bottom of the backslope and the bottom of the foreslope, unless otherwise approved in writing by the County Engineer prior to installation.
- M. Road crossing shall be bored. The depth below the road surface shall match the minimum depth of cover for the respective utility.

6. NON-CONFORMING WORK

The County Engineer may halt the installation of any time if the applicant's work does not meet the requirements set forth in this Utility Permit Application.

7. COUNTY INFRACTION

Violation of this permit is a county infraction under Iowa Code Section 331.307, punishable by a civil penalty of \$100 for each violation. Each day that a violation occurs or is permitted to exist by the applicant constitutes a separation offense.

8. HOLD HARMLESS

The utility company shall save this county harmless of any damages resulting from the applicant's operations. A copy of a certificate of insurance naming this county as an additional insured for the permit work shall be filed in the County Engineer's Office prior to installation. The minim limits of liability under the insurance policy shall be \$1,000,000.

9. PERMIT REQUIRED

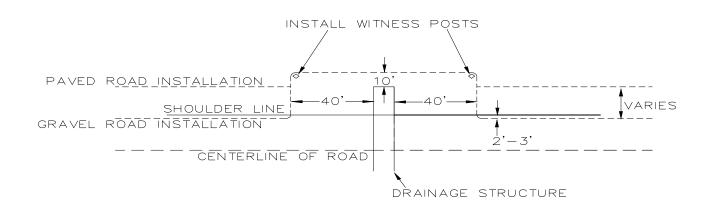
No applicant shall install any lines unless such applicant has obtained a Utility Permit from the County Engineer and has agreed in writing that said installation will comply with all ordinances and requirements of the county for such work. Applicants agree to hold the county free from liability for all damage to applicant's property which occurs proximately as a result of the applicant's failure to comply with said ordinances or requirements.

10. RELOCATION

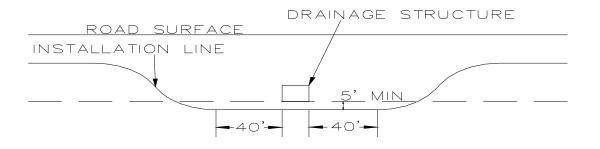
The applicant shall, at any time subsequent to installation of utility lines, at the applicant's own expense, relocate or remove such lines as may become necessary to conform to new grades, alignment or widening or ROW resulting from maintenance or construction operations for highway improvements.

	COMPANY:
SIGNATURE: Quanta X. A	llipt
RECOMMENDED FOR APPROVAL	
DATE:	
	COUNTY ENGINEER
APPROVAL:	
DATE:	
	CHAIRMAN, BOARD OF SUPERVISORS

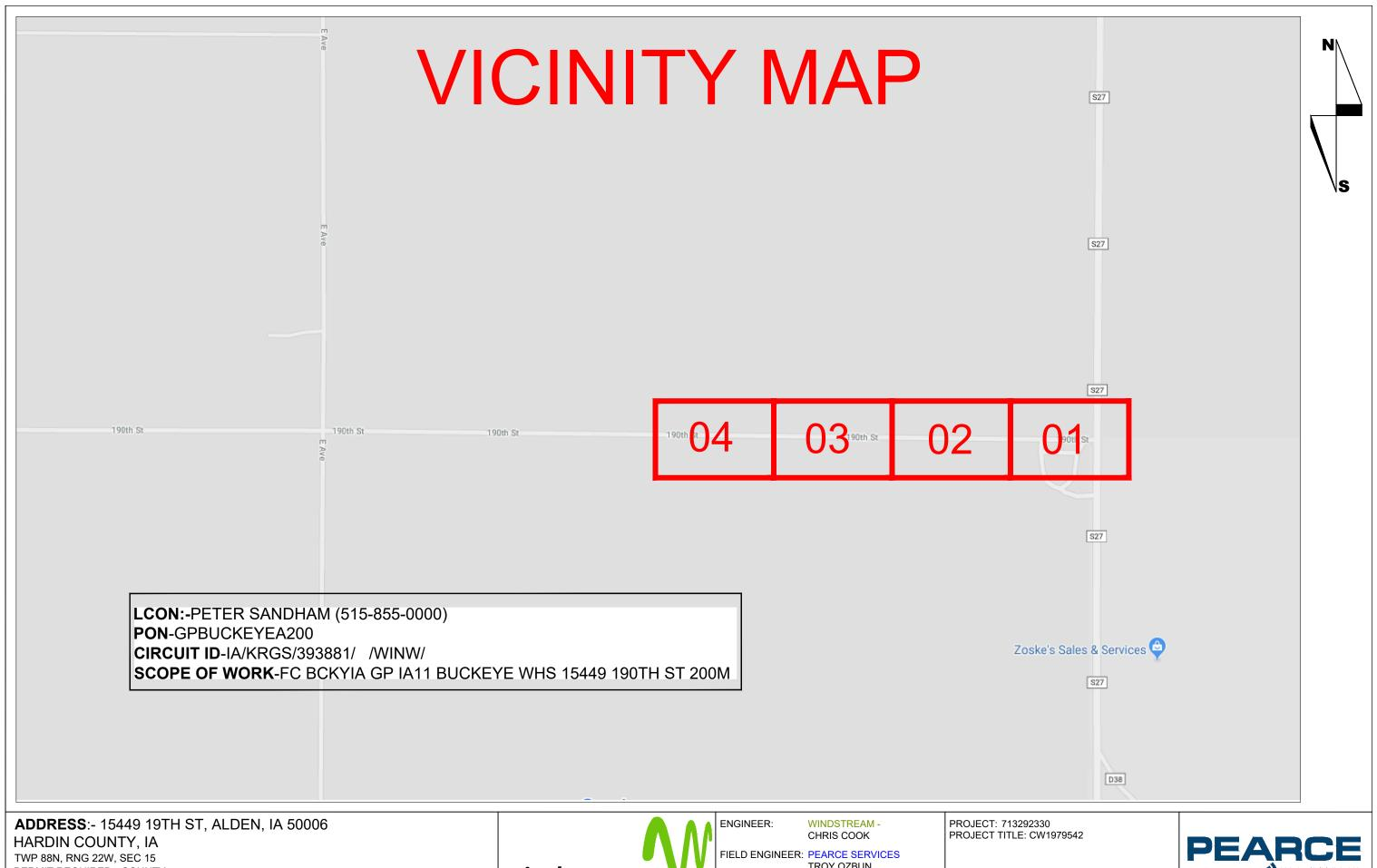
NON-BORED INSTALLATION DETAIL



BORED INSTALLATION DETAIL



January 2012



PERMIT REQUIRED - COUNTY LOCATE ALL FACILITIES PRIOR TO DIGGING

IA - IOWA ONE CALL - 811 - 1-800-292-8989 SCALE: NTS



TROY OZBUN

DRAWN BY:

PEARCE SERVICES SALEEM ALBI

EXCHANGE: BCKYIAXO SHEET: VICINITY MAP

DATE: 10/25/2019



EXCHANGE NAME:	ВСКҮІАХО	W.O. # 713292330							
W.O.TITLE	CW1979542								
	SHEET # 01	SHEET # 03	SHEET#04	TOTAL					
LINIT CODE.	EST.	EST.	EST.	ECT OLIANITITY					
UNIT CODE:	QUANTITY	QUANTITY	QUANTITY	EST. QUANTITY					
BFO48	2543			2543					
BFO48I	202	82	281	565					
BM60(1)(1.25)PF	152	82	71	305					
WHO1(B)	2			2					
BM2C	1			1					
WHBFO	1			1					
HOMW(B)	2			2					
BM53FI	2	1	1	4					
BDO		1		1					
BM2		1	2	3					
BFOV(1)(1.25)			10	10					
BHF(24X36X24)T			1	1					
HBFO(48)			1	1					
HO1(B)			40	40					
BDO-CWDM			1	1					
BM2P			1	1					
PM21F(12)200			1	1					

ADDRESS:- 15449 19TH ST, ALDEN, IA 50006

HARDIN COUNTY, IA TWP 88N, RNG 22W, SEC 15 PERMIT REQUIRED - COUNTY

LOCATE ALL FACILITIES PRIOR TO DIGGING IA - IOWA ONE CALL - 811 - 1-800-292-8989



SCALE: NTS

WINDSTREAM -CHRIS COOK ENGINEER:

FIELD ENGINEER: PEARCE SERVICES TROY OZBUN

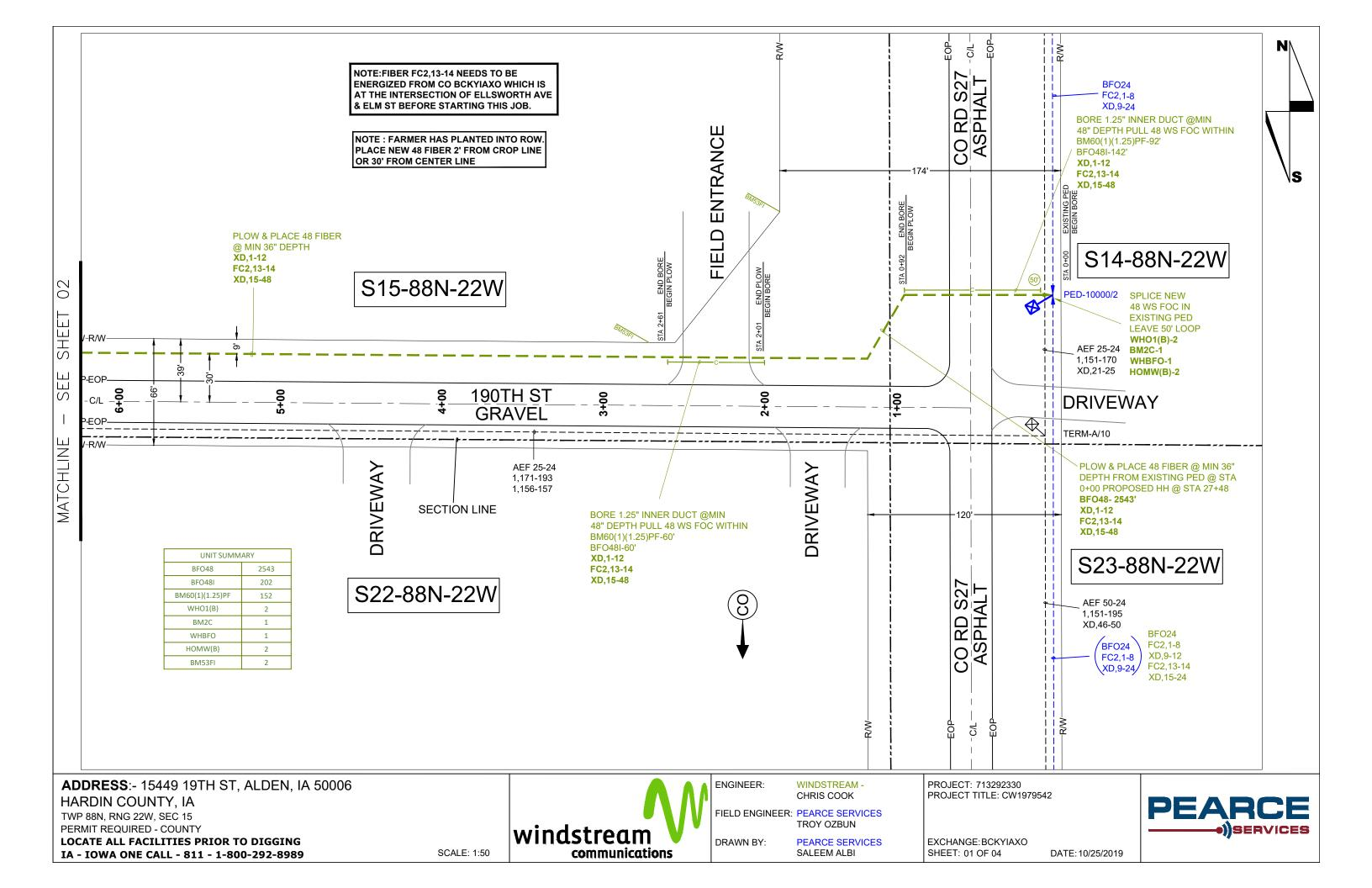
PEARCE SERVICES SALEEM ALBI DRAWN BY:

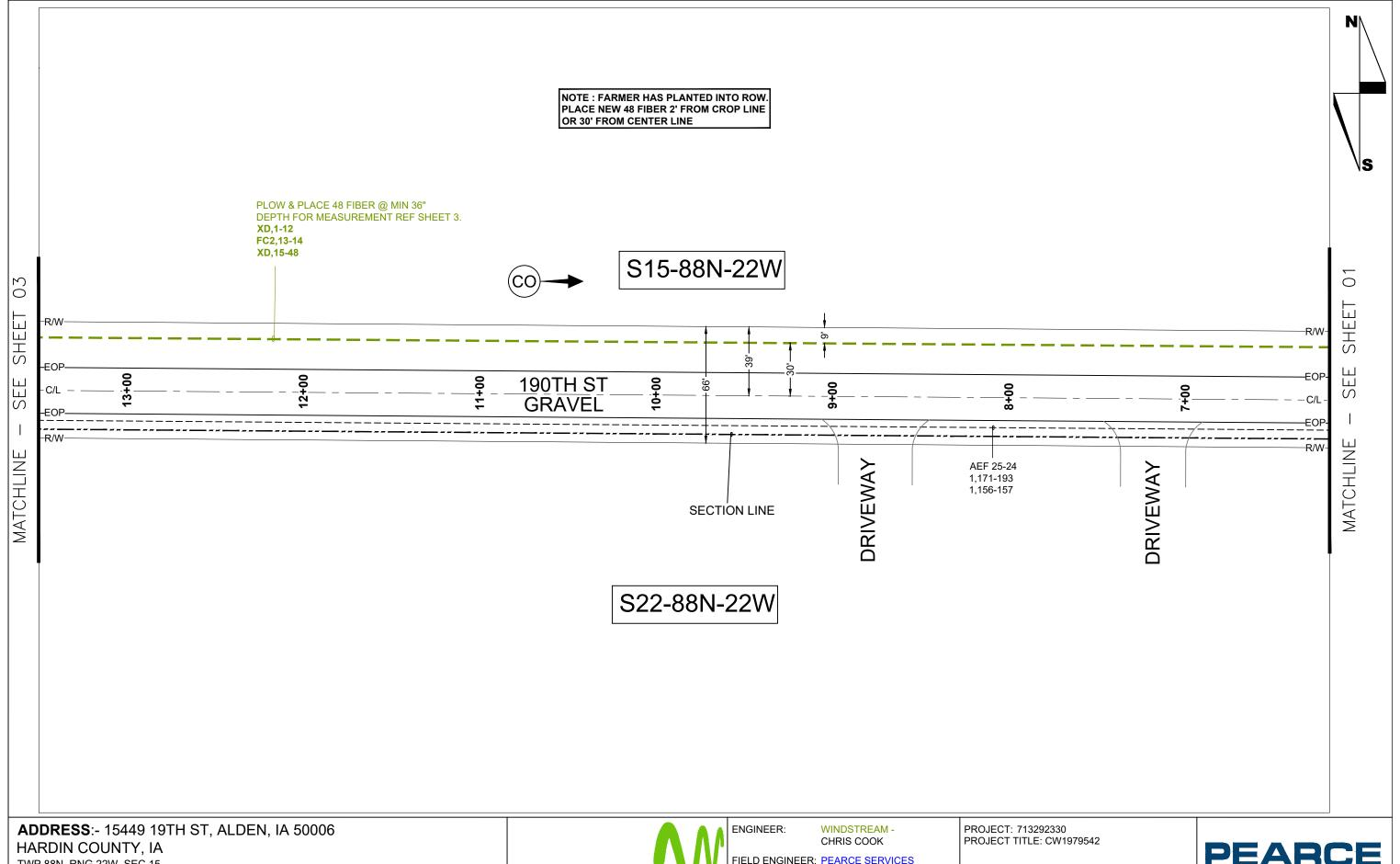
PROJECT: 713292330 PROJECT TITLE: CW1979542

EXCHANGE: BCKYIAXO

SHEET: UNIT SUMMARY DATE: 10/25/2019







TWP 88N, RNG 22W, SEC 15 PERMIT REQUIRED - COUNTY LOCATE ALL FACILITIES PRIOR TO DIGGING

IA - IOWA ONE CALL - 811 - 1-800-292-8989

windstream communications

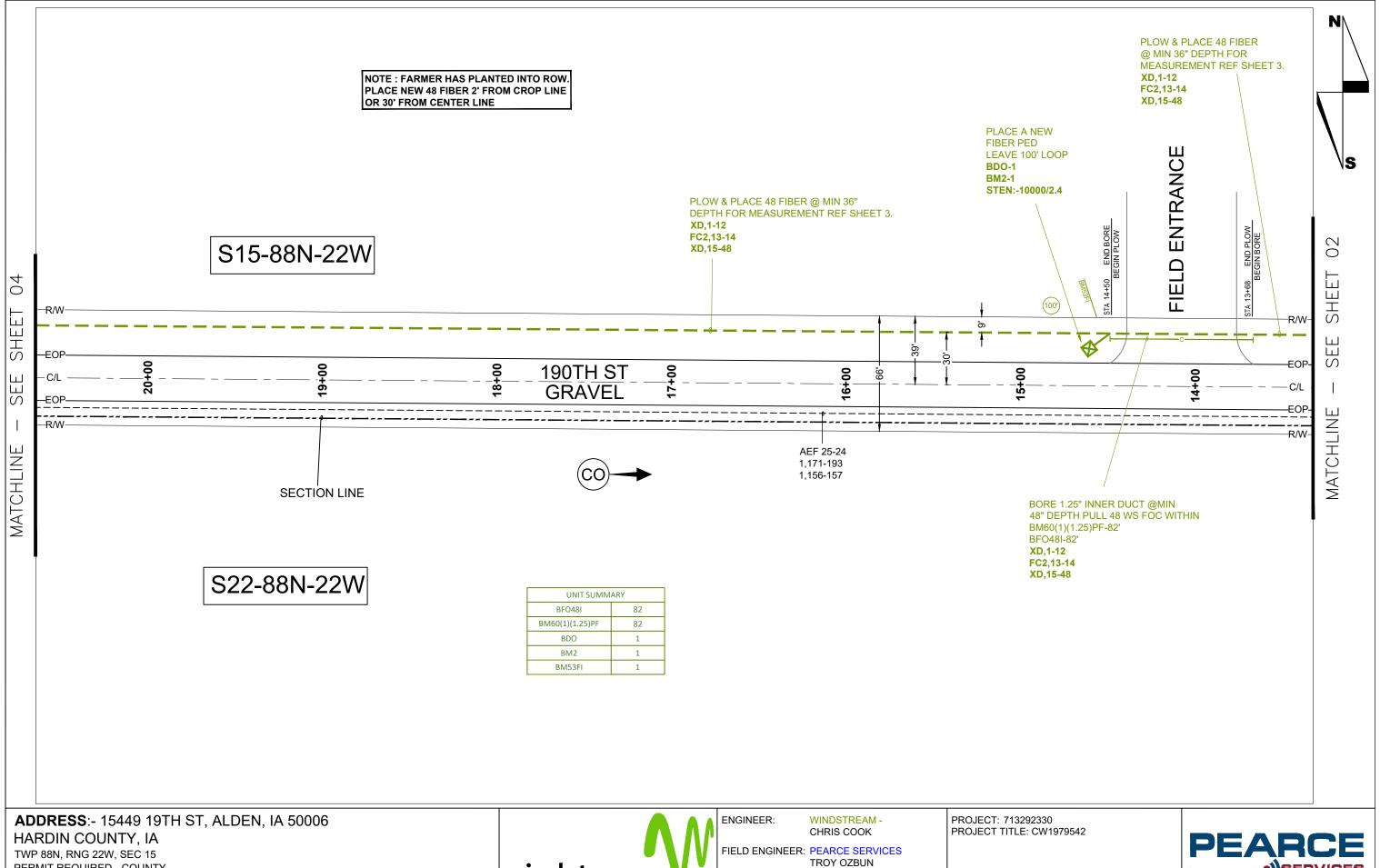
SCALE: 1:50

FIELD ENGINEER: PEARCE SERVICES TROY OZBUN

DRAWN BY: PEARCE SERVICES SALEEM ALBI

EXCHANGE: BCKYIAXO SHEET: 02 OF 04

DATE: 10/25/2019



TWP 88N, RNG 22W, SEC 15 PERMIT REQUIRED - COUNTY

LOCATE ALL FACILITIES PRIOR TO DIGGING IA - IOWA ONE CALL - 811 - 1-800-292-8989

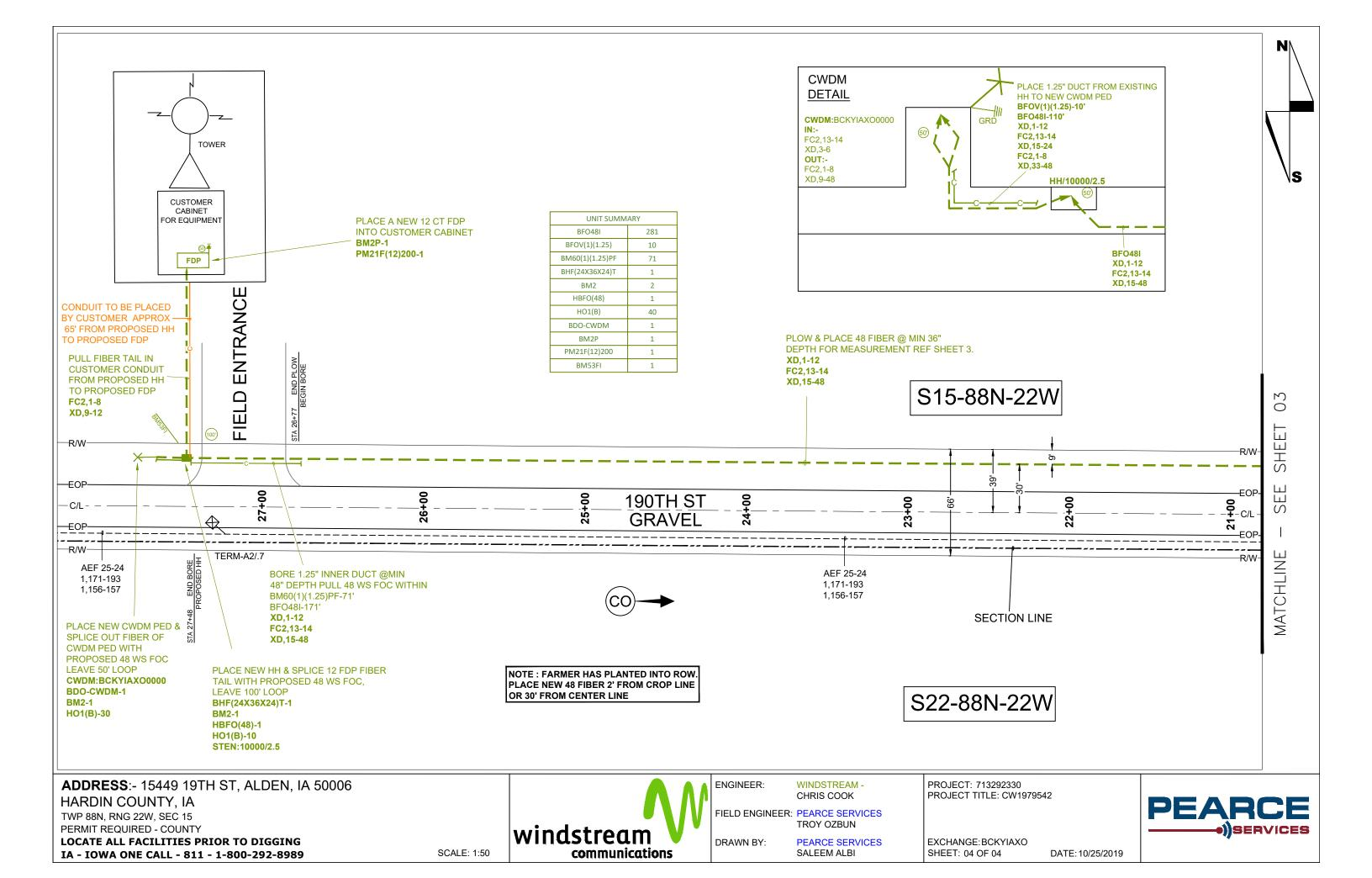


SCALE: 1:50

DRAWN BY: PEARCE SERVICES SALEEM ALBI

EXCHANGE: BCKYIAXO SHEET: 03 OF 04

DATE: 10/25/2019



HARDIN CO. SHERIFF'S OFFICE

David L. McDaniel 1116 14th Avenue Eldora, Iowa 50627 541-939-8189 I-800-568-4373 Fax 641-939-8249



A New Century of Service

19-20 Fiscal Year	October fees	
0001-1-05-1000-440003	Civil Fees	\$ 2,609.40
0001-1-05-1000-440004	Civil Mileage	\$ 1,357.00
0001-1-05-9000-440001	Mental Transports	\$
		\$ 3,966.40
19-20 Fiscal Year	October fees	
0001-1-05-1000-250100	Contract Law	\$ 16,648.96
0001-1-05-1000-250200	Care Prisoners	\$ -
0001-1-05-9000-440002	Driving Records	\$ 6.50
0001-1-05-1000-440006	Purchase Permits	\$ -
0001-1-05-1000-441000	Weapon Permits	\$ 1,080.00
0001-1-05-1000-443000	Work Release	\$ -
0001-1-05-1000-445000	Sex Offender Reg.	\$ 25.00
0001-1-05-1000-550001	Copy Reports	\$ 30.00
0001-1-05-1000-850100	CO ENF Surcharge	\$ 370.00
0001-1-05-1000-440007	Fingerprint fees	\$ 110.00
0001-4-05-1000-259465	Social Security Reward	
	Total:	\$ 18,270.46
	Total fees	\$ 22,236.86
Funds paid to Treasurer on 10/31/2019	FY 19/20	

HARDIN COUNTY'S POLICY

FOR PUBLIC COMMENT

- The "Public Comments" section of the agenda is your opportunity to address items not on the agenda. A speaker may speak to one (1) issue per meeting for a maximum of three (3) minutes. Official action cannot be taken by the Board at that time, but may be placed on a future agenda or referred to the appropriate department. Keep items germane and refrain from personal or slanderous remarks.
- 2. The public may address any item on the agenda after recognition by the Chair. State your name, address, and group affiliation (if appropriate). You may speak one (1) time for a maximum of three (3) minutes.

Adopted this 1st day of July, 2009.

HARDIN COUNTY BOARD OF SUPERVISORS

Vim Johnson, Chair

Erv Miller, Member

Ens Miller

Ed Bear, Member